

India Meteorological Department (Ministry of Earth Sciences)

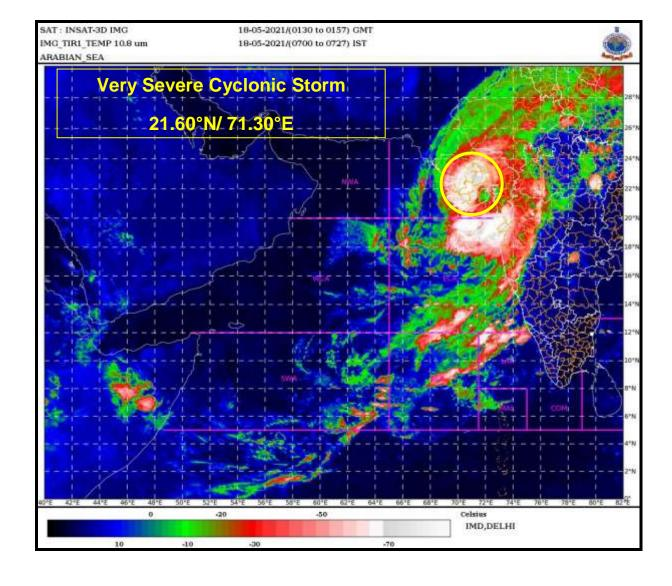
HOURLY UPDATE ON SEVERE CYCLONIC STORM 'TAUKTAE' OVER SAURASHTRA

BULLETIN NO. 22

DATE: 18-05-2021 TIME OF ISSUE: 0830 HRS IST

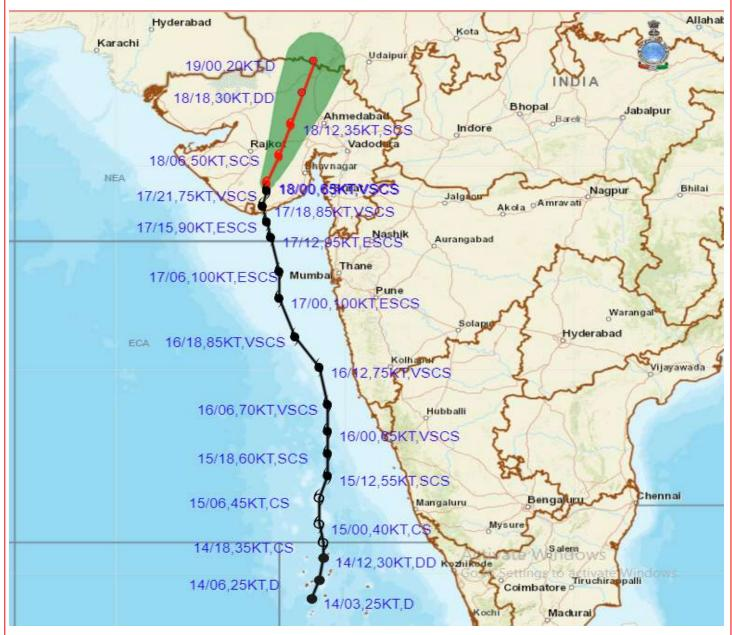
DATE/TIME (IST) OF	BASED ON 18-05-2021 (0730 HRS IST)
OBSERVATION	DASED UN 10-U3-2U21 (U/3U HK3 131)
LOCATION LATITUDE/LONGITUDE	THE VERY SEVERE CYCLONIC STORM 'TAUKTAE' WEAKENED INTO A SEVERE CYCLONIC STORM AND LAY CENTRED AT 0730 HRS IST OF 18 TH MAY 2021 OVER SAURASHTRA, NEAR LAT. 21.60°N AND LONG. 71.30°E, ABOUT 110 KM NORTHNORTHEAST OF DIU AND 10 KM EAST OF AMRELI.
CURRENT INTENSITY NEAR CENTRE	110-120 KMPH GUSTING TO 130 KMPH
PAST MOVEMENT	VERY SEVERE CYCLONIC STORM 'TAUKTAE' MOVED NORTH- NORTHEAST WARDS WITH A SPEED OF 10 KMPH DURING PAST 06 HOURS.
FORECAST MOVEMENT AND INTENSITY	IT WOULD MOVE NORTH-NORTHEAST WARDS AND WEAKEN GRADUALLY INTO A CYCLONIC STORM DURING NEXT 03 HOURS.
FORECAST RAINFALL	LIGHT TO MODERATE RAINFALL AT MOST PLACES WITH HEAVY TO VERY HEAVY FALLS AT A FEW PLACES AND EXTREMELY HEAVY FALLS AT ISOLATED PLACES VERY LIKELY OVER GUJARAT REGION AND HEAVY TO VERY HEAVY FALLS & EXTREMELY HEAVY FALLS AT ISOLATED PLACES VERY LIKELY OVER SAURASHTRA ON 18 TH MAY. ISOLATED HEAVY RAINFALL ALSO LIKELY OVER KUTCH DURING THE SAME PERIOD.
FORECAST WIND SPEED (KMPH)	GALE WINDS SPEED REACHING 110-120 KMPH GUSTING TO 130 KMPH LIKELY TO PREVAIL ALONG & OFF GUJARAT COAST AMRELI, BHAVNAGAR, BOTAD; 95-115 KMPH GUSTING TO 125 KMPH OVER DIU, GIR SOMNATH, JUNAGARH, KHEDA, BHARUCH, ANAND, SOUTH AHMEDABAD AND 65-75 KMPH GUSTING TO 85 KMPH OVER JAMNAGAR, PORBANDAR, RAJKOT & MORBI TILL MORNING OF 18 TH AND GRADUALLY DECREASE THEREAFTER. SQUALLY WIND SPEED REACHING 45-55 KMPH GUSTING TO 65 KMPH LIKELY TO PREVAIL ALONG & OFF DADRA, NAGAR HAVELI, DAMAN, VALSAD, NAVSARI, SURAT, SURENDRA

	NAGAR AND RAJKOT DISTRICTS AND 40-50 KMPH GUSTING TO
	60 KMPH OVER DEVBHOOMI DWARKA & KUTCH TILL DURING
	NEXT 6 HOURS AND GRADUALLY DECREASE THEREAFTER.
FORECAST STORM	TIDAL WAVE ABOVE ASTRONOMICAL TIDE IS LIKELY TO
SURGE	INUNDATE COASTAL AREAS DURING NEXT 03 HOURS, AS PER
	DETAILS BELOW:
	ABOUT 2-3 METER (M) OVER ANAND, AMRELI, GIR SOMNATH,
	DIU & BHAVNAGAR, 1-2 M OVER BHARUCH, SOUTHERN PARTS
	OF AHMEDABAD DURING NEXT 03 HOURS.
FORECAST FOR	ISOLATED HEAVY RAINFALL LIKELY OVER NORTH KONKAN
	DURING NEXT 06 HOURS.
COASTAL	GALE WIND SPEED REACHING 50-60 GUSTING TO 70 KMPH
MAHARASHTRA	ALONG & OFF EXTREME NORTH MAHARASHTRA COAST AND
	SPEED REACHING 40-50 GUSTING TO 60 KMPH ALONG & OFF
	REMAINING PARTS OF NORTH MAHARASHTRA COAST DURING
	NEXT 06 HOURS.
REALISED WEATHER	WIND REPORTED AT 0730 HOURS IST OF 18.05.2021:
REALISED WEATHER	BHAVNAGAR: 83 KMPH, AMRELI: 70 KMPH, SURAT: 55 KMPH,
	RAJKOT: 59 KMPH AND KESHOD: 39 KMPH.
OLLIADAT O DILL	RAJKOT: 59 KIMPH AND KESHOD: 39 KIMPH.
GUJARAT & DIU	
	RAINFALL IN CM (REPORTED DURING 0830 HOURS IST OF
	17.05.2021 TO 0730 HOURS IST OF 18.05.2021): SURAT- 8.5,
	AMRELI – 11.6 AND BHAVNAGAR- 6.0.





OBSERVED AND FORECAST TRACK ALONGWITH CONE OF UNCERTAINTY OF VERY SEVERE CYCLONIC STORM "TAUKTAE" OVER SAURASHTRA BASED ON 0000 UTC OF 18TH MAY, 2021



DATE/TIME IN UTC IST=UTC + 0530

L: LOW PRESSURE AREA

WML: WELL MARKED LOW PRESSURE AREA

D: DEPRESSION (17-27 KT)

DD: DEEP DEPRESSION (28-33 KT) CS: CYCLONIC STORM (34-47 KT)

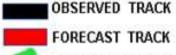
SCS: SEVERE CYCLONIC STORM (48.63KT)

VSCS: VERY SEVERE CYCLONIC STORM (64-89 KT)

ESCS: EXTREMELY SEVERE CYCLONIC STORM (90-119 KT)

Sucs: SUPER CYCLONIC STORM № 120 KT)

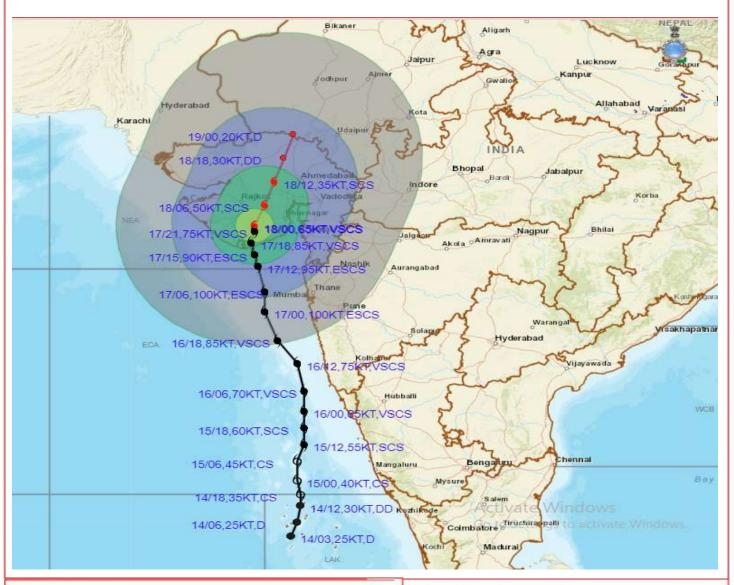




CONE OF UNCERTAINTY



OBSERVED AND FORECAST TRACK ALONGWITH CONE OF UNCERTAINTY OF VERY SEVERE CYCLONIC STORM "TAUKTAE" OVER SAURASHTRA BASED ON 0000 UTC OF 18TH MAY, 2021



DATE/TIME IN UTC IST=UTC + 0530

L: LOW PRESSURE AREA

WML: WELL MARKED LOW PRESSURE AREA

D: DEPRESSION (17-27 KT)
DD: DEEP DEPRESSION (28-33 KT)

CS: CYCLONIC STORM (34-47 KT)

SCS: SEVERE CYCLONIC STORM (48.63KT)

VSCS: VERY SEVERE CYCLONIC STORM (64-89 KT)

ESCS: EXTREMELY SEVERE CYCLONIC STORM (90-119 KT)

SuCS: SUPER CYCLONIC STORM @ 120 KT)

•	LESS	THAN	34	KT

34-47 KT

≥ 48 KT

OBSERVED TRACK
FORECAST TRACK

CONE OF UNCERTAINTY

AREA OF MAXIMUM SUSTAINED WIND SPEED:

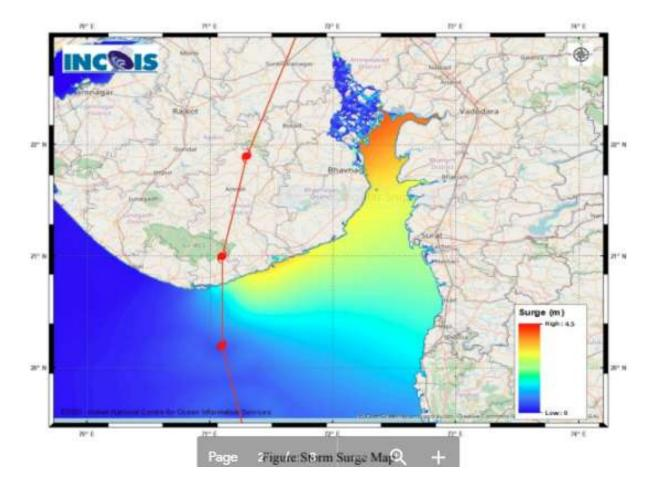
28-33 KT (52-61 KMPH)

34-49 KT (62-91 KMPH) 50-63 KT (92-117 KMPH)

≥ 64 KT (≥118 KMPH)

IMPACT OVER THE SEA

MSW (knot/kmph)	Impact	Action
28-33 (52-61)	Very rough seas	Total suspension of fishing operations
34-49 (62-91)	High to very high seas	Total suspension of fishing operations
50-63 (92-117)	Very high seas	Total suspension of fishing operations
≥ 64 (≥118)	Phenomenal	Total suspension of fishing operations



STORM SURGE GUIDANCE FROM INCOIS BASED ON 0530 HRS IST OBSERVATIONS

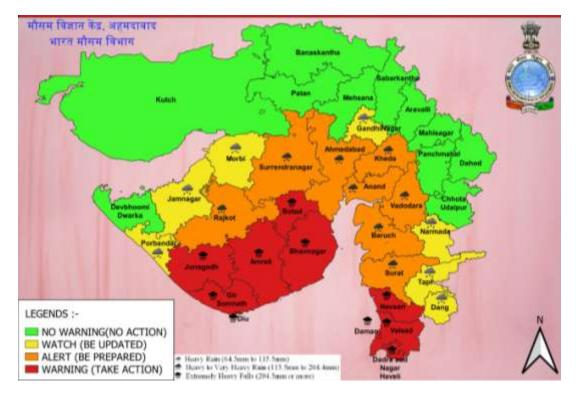
STORM SURGE HEIGHT INFORMATION:

Open with 🔻

* The below listed surge heights are over and above ast

MANDAL/TALUK	DISTRICT	STATE / UNION TERRITORY	NEAREST PLACE OF HABITATION	STORM SURGE (m)	EXPECTED INUNDATION EXTENT (km)
Khambhat	Anand	Gujarat	Mitli	3.0-4.5	Upto 9.15
Bhavnagar	Bhavnagar	Gujarat	Narbad	3.0-4.2	Upto 2.90
Rajula	Amreli	Gujarat	Patva	2.1-3.8	Upto 1.08
Mundra	Bhavnagar	Gujarat	Vadgam	3.5-3.7	Upto 1.36
Jafarahad	Amreli	Gujarat	Rohisa	1.9-3.5	Upto 0.23
Vagra	Bharuch	Gujarat	Harinagar	1.8-3.4	Upto 0.88
Mahuva	Bhavnagar	Gujarat	Gadhada	1.6-3.3	Upto 0.31
Talaja	Bhavnagar	Gujarat	Talaja	1.6-3.2	Upto 0.39
Bharuch	Bharuch	Gujarat	Kasva	1.9-3	Upto 0.19
Hanset Mahal	Bharuch	Gujarat	Kantiyajal	1.7-3	Upto 4.41
Olpad	Surat.	Gujarat	Vansva	2.1-2.7	Upto 1.16
Una	Junagadh	Gujarat	Una	0.8-2.7	Upto 0.56
Hazira	Surat	Gujarat	Hajira Ina (ina)	1.8-2.6	Upto 1.33
Chorasi	Surat	Gujarat	Bhimpor	0.8-2.5	Upto 2.31
Navsari	Navsari	Gujarat	Borsi	1.5-2.4	Upto 0.64
Gandevi	Navsari	Gujarat	Mendhar	1.9-2.1	Upto 1.26
Valsad	Valsad	Gujarat	Malvan	1.6-2.1	Upto 0.51
Daman	Daman	Duman and Diu	Daman	1.4-1.8	Upto 0.12
Umargam	Valsad	Gujarat	Umargam	1.6-1.7	Upto 0.21
Dahanu	Palghar	Maharashtra	Narpad	0.7-1.5	Upto 1.05
Palghar	Palghar	Maharashtra	Akkarputti	0.5-1.2	Upto 0.75
Diu	Diu	Duman and Diu	Diu	0.9-1.1	Upto 0.32
Vasai	Palghar	Maharashtra	Jalsar	0.6-1.1	Upto 1.13
Wada	Thane	Maharashtra	Juchandra	1.1-1.1	Upto 0.21
Borsad	Anand	Gujarat	Tithor	1.4-1.5	Upto 0.52
Alibag	Raigarh	Maharashtra	Ranjankhar Davali	0.3-0.9	Upto 1.90
Bombay	Mumbai City	Maharashtra	Greater Bombay	0.7-0.9	Nil
Kodinar	Gir Somnath	Gujarat.	Chhara	0.4-0.8	Upto 0.32
Panvel	Raigarh	Maharashtra	Gavhan	0.7-0.8	Upto 0.72
Uran	Raigath	Maharashtra	Jasai	0.7-0.8	Upto 2.40
Murud	Raigarh	Maharashtra	Borti	0.5-0.7	Upto 0.21
Dapoli	Ratnagiri	Maharashtra	Tadachakond	0.4-0.5	Upto 0.11
Mandangarh	Ratnagiri	Maharashtra	Danda	0.4-0.5	Nil

HEAVY RAINFALL WARNING FOR GUJARAT STATE TILL 0830 HOURS IST OF 18TH MAY



HEAVY RAINFALL WARNING FOR GUJARAT STATE FROM 0830 HOURS IST OF 18^{TH} TO 0830 HOURS IST OF 19^{TH} MAY



WIND WARNING FOR GUJARAT STATE FROM 17^{TH} NIGHT TO 18^{TH} MAY NOON.

